# Linking Watershed Education and Outdoor Physical Activities Through Communications Technology (QR Codes)











- The City of Laredo has an estimated population in excess of 236,091 people (2010 U.S. Census)
- Close to 50% of the population is under the age of 25
- A high percentage of all the households in Laredo still have what's considered a low mean annual income per year, defining Laredo as an Environmental Justice Community.
- Laredo's explosive growth has not only put more stress on the environment, but it has also placed burdens on all local school systems as they try to provide good quality education to this rapidly increasing population.
- The City of Laredo faces high rates of obesity and diabetes.

#### **Chacon Creek Hike & Bike Trail**

- ✓ Largest watershed in Laredo- 116 sq miles
- ✓ Walking Trail- 6 miles
- ✓ Since 2007, the City of Laredo has invested about 4 million in the building of this hike & bike trail
- ✓ Currently in Phase 2 of restoration project

- ✓ Phase 3 is expected in May
- ✓ Phase 4- final phase, is expected next year in 2015
- ✓ By the end of all 4 phases, 7.5 million is the estimated investment toward the building and restoration of the Chacon Creek Hike and Bike Trail.



### **Chacon Creek Hike & Bike Trail**

State and federal grant funding is essential for the implementation critical Master Plan improvements.

Chacon Creek Watershed has been negatively affected by:

- encroachment of development into the floodplain
- illegal dumping
- loss of native vegetation due to clearing and invasive species.



#### **Chacon Creek Hike & Bike Trail**

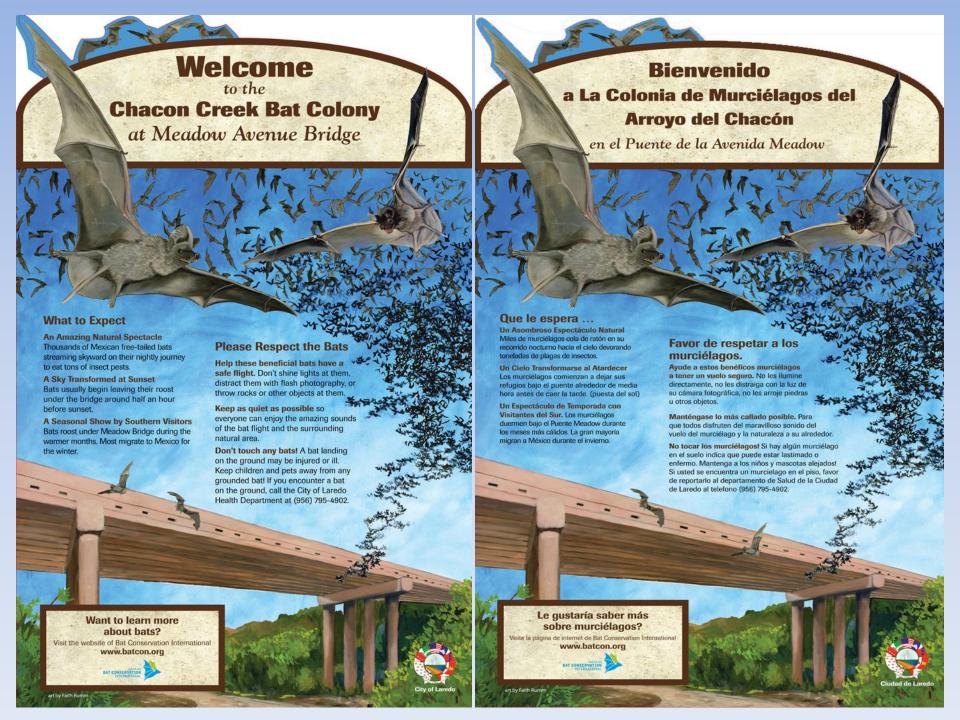
Agencies that have been involved in the Chacon Creek watershed projects have been the:

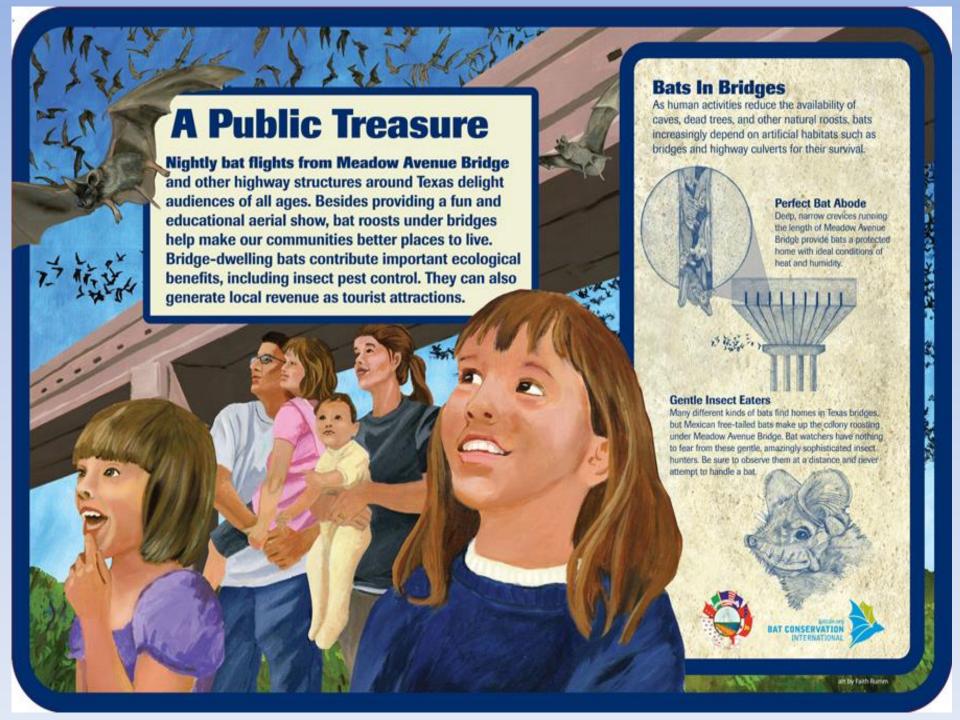
- Environmental Protection Agency
- National Park Service
- U.S. Department of Transportation
- Department of Housing and Urban Development
- Texas Parks and Wildlife
- Army Corps of Engineers.

Laredo city leaders envision the creek offering recreational, educational, and economic opportunities by developing amenities, including a hike and bike trail system and a regional park.











# **Chacon Creek Education**



#### **Project Proposal**

- Informative plaques, or signs to be placed at a local creek in Laredo, Chacon Creek Hike & Bike Trail.
- These signs will serve as an educational model tool for the public that is visiting the site.
- The informative signs will show several aspects of what a watershed is and the function of it as well as information on the different types of animals and plants that live along the Chacon Creek trail.

# Quick Response Code (QR Code)

• In addition, we would like to input a <u>QR (Quick Response)</u> Code in each plaque.

E-mail





**ESD** Website

 This specific barcode will be linked to an educational website that we would create for further detailed information on the specific item they are viewing and reading about.

# **QR** Code Application

- With the increase of technology within the community, local schools, and environmental programs, anyone can have access to these barcodes by simply uploading the free application on their tablet, iPhone, or other electronic device.
- The application is called "QR Scanner" and by scanning these barcodes with their electronic device, it will send them directly to the educational website, we would create; pertaining to the specific detail on plaque.



# Registration

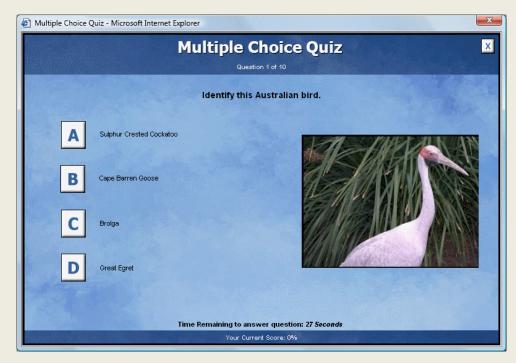
- Website will prompt them to register with:
  - First name
  - Last Name
  - E-mail Address
  - School
- Proof of visiting the location and targeting which informative plaque they were viewing at that particular time.

#### For Example:

Student ID:	(Student ID is required if purchasing via vouchers if purchasing on a creditcard, Student ID or email address is acceptable)
First Name:	
Last Name:	
Semester:	Choose A Semester ▼
	Enter

#### **Evaluation**

 After they have visited all signs, they will be prompted to take a short multiple choice quiz regarding the information on the signs to test their knowledge regarding the watershed's function, along with its flora and its fauna.



# **Certificate of Completion**

After they have completed the quiz, with a 100% score, they will receive a Certificate of Completion with their name on it, and can be printed out from website.



#### Incentives

- Local schools
  - Teachers can use this as an incentive for test grades, extra points, or environmental projects.
- City of Laredo Departments
  - By presenting other departments with the Certificate of Completion, they can provide incentives or rewards of different kinds, such as, discount coupons for gym memberships, general stores, t-shirts, caps, or other services provided.





#### Health Issues

- Great motivational tool!
- This project will allow people to exercise without them being aware of it in hopes of completing the trail and gaining incentives.





# **Target Audience**

- The target audience for this proposal is the general public of <u>all ages</u> which includes students in elementary, middle, high school, teenagers, adults, senior citizens, and people with health issues, such as obesity and diabetes.
- For younger children, it will serve as a sharing experience with their parents as well, since they are the ones who may invite them to this trail and help them complete this activity.









Tracey King-Nuñez
Program Coordinator
City of Laredo
Environmental Services Dept
Stormwater Division
619 Reynolds St.





Tel: (956) 794-1650 ext. 1534

**Laredo, TX 78040** 

tnunez@ci.laredo.tx.us

